# Mitigation Options for Wind Energy Projects

Presented by Josiah Maine Wildlife Biologist Burns & McDonnell

October 2, 2023





### **Compensatory Mitigation Options**

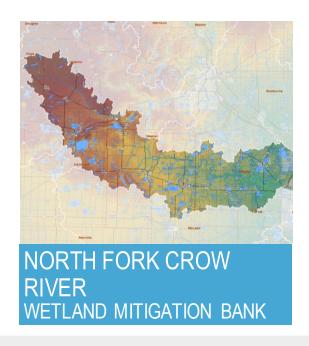
- Stream & Wetland Mitigation Banks
- Conservation Banks
- Eagle Protection & Offset Program
- Turn-keys/Permittee Responsible Mitigation



#### **Stream & Wetland Mitigation Banks**

- Stream & wetland restoration ahead of impacts
- ► Established and approved crediting system with regulatory agencies





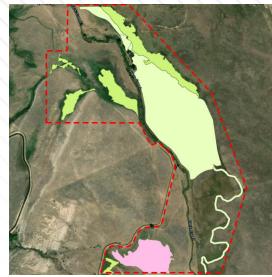




#### **Park Creek**

- 250-acre Wetland Mitigation Bank on the Front Range of Colorado
- Larimer County, Service area extends
   South toward Denver
- Re-establishment/creation of 55 acres of wetlands adjacent to Park Creek
- Rehabilitation of 30 acres of existing wetlands
- Currently in final approval with Omaha District USACE



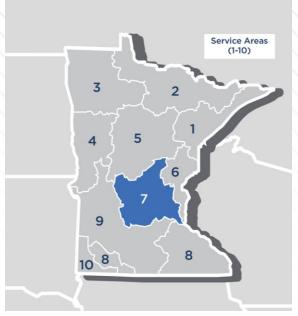




#### North Fork Crow River

- Wetland Restoration in Meeker County, Minnesota
- ▶ 83 acres of shallow marsh and wet meadow wetland complex restored
- Over 70 native plant species seeded
- Minnesota pre-determined service area 7
- Approved, selling credits, and being monitored



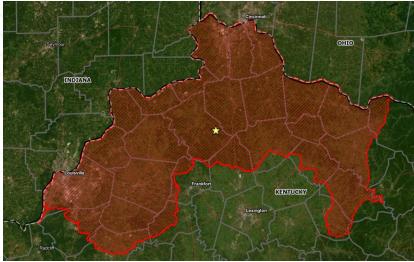




#### **Richland Creek**

- ▶ 1,250 acres in Owen County, Kentucky
- Over 115,000 linear feet of streams to be restored, rehabilitated, preserved, and protected
- Light-touch and minimal clearing construction approach
- Serves the Louisville and Cincinnati areas







#### **Conservation Banks**

- Species-specific benefits ahead of impacts
- Established and approved crediting system with regulatory agencies





#### **Puzzle Creek**

- Conservation Bank for Western Joshua Tree (Yucca brevifolia) in LA County
- 320 acres total, including 4 acres of arid dry wash state waters
- October 2020 Emergency Listing, recently passed Western Joshua Tree Conservation Act
- California Department of Fish and Wildlife
- Service Area: Inyo, Kern, Los Angeles, Mono, Riverside, and San Bernardino Counties





## **Chariton Hills Conservation Bank**

▶ 1,300 +/- acres contiguous with State of Missouri Conservation Areas

Species present: Indiana bat, northern long-eared bat, little brown bat, tricolored bat























#### **Using Credits to Offset Impacts**

- Contact the bank owner to discuss potential project needs and credit contracting options
- Include credits in discussions with USFWS
- Upon concurrence of USFWS, Permittee pays for credits and is done

   the bank owner takes care of USFWS notices, ledger, endowment,
  and biological obligations

#### **Advantages of Conservation Banks**

#### For the Project Developer


- Pre-approved credits provide mitigation certainty
- Less internal staff time spent on developing mitigation solution
- Banks have been shown to reduce permit timeframes
- No interim, long-term site management or ledger tracking
- Third-party credits sever mitigation liability

#### **For Agencies**

- Saves time
- Reduces review time for permit decisions
- Consolidates mitigation
- Permanent protection of resources
- Conservation ahead of impacts

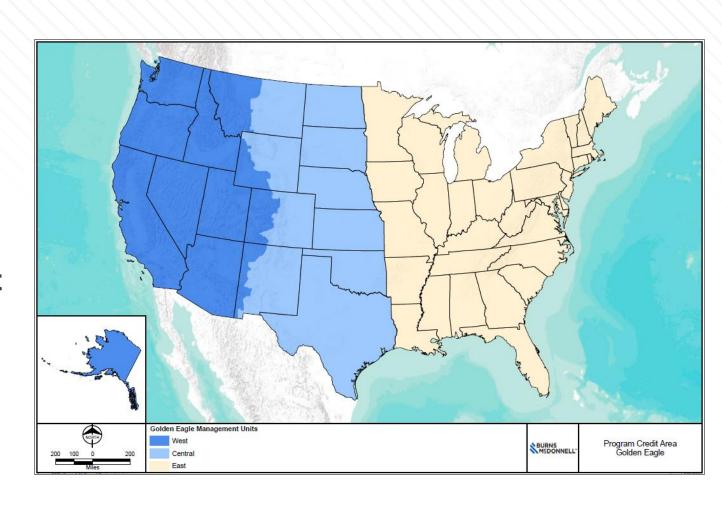
#### **Eagle Protection & Offset Program (EPOP)**

- ► EPOP has been established by Burns & McDonnell through an agreement with the USFWS which requires species-specific environmental enhancements.
- Credits are generated by EPOP through specifically approved power pole retrofit activities.
- Third parties can use these credits to offset their corresponding permitted eagle incidental take within the same eagle flyway.



#### **EPOP Benefits**

- **▶** USFWS-supported
- ▶ Nation-wide approach
- ► Long-term fix = 30-year credit
- Streamlined solution
- ► Local collaboration



#### **Turn-keys/Permittee Responsible Mitigation**

- Project-specific mitigation
- ➤ Tailored to the needs of the client



#### Moosa Creek

- Riparian Restoration in San Diego County
- 67 acres of habitat for threatened and endangered species: Least Bell's Vireo & Southern Willow Flycatcher
- Permittee Responsible solution for Marine Corps Air Station Camp Pendleton through USFWS
- Currently finishing plantings, managing vegetation, and completing the first year of annual reporting







## MITIGATION QUESTIONS?



Paul Sherman

National Mitigation Banking Acquisition and Planning Lead

916-577-0659

pasherman@burnsmcd.com



Josiah Maine

Biologist & Chariton Hills Conservation
Bank Manager

816-448-7519

jjmaine@burnsmcd.com

# BURNS MCDONNELL.